GEOCHRONOLOGY AND PETROGENESIS OF ADIRONDACK IGNEOUS AND METAMORPHIC ROCKS

James M. McLelland, Department of Geology, Colgate University, Hamilton, NY 13346

INTRODUCTION AND GEOCHRONOLOGY

The Adirondacks form a southwestern extension of the Grenville Province (figure 1) and are physiographically divided into the Adirondack Highlands (granulite facies) and Lowlands (amphibolite facies) by a broad zone of high strain referred to as the Carthage-Colton Mylonite Zone (figs. 2,3) which is continuous with the Chibougamau-Gatineau line, or Labelle shear zone, in Canada (AB on figure 1). Together these two zones separate the Grenville Province into two major blocks with the Central Granulite Terrane (CGT) lying east of AB and the Central Metasedimentary Belt (CMB) and Central Gneiss Belt (CGB) lying to the west. Within the southwestern portion of the Grenville Province further subdivisions exist and are shown in figure 3.

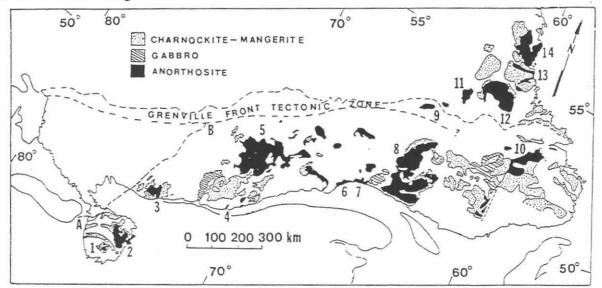


Figure 1. Generalized map of anorthositic massifs within the Grenville Province and adjacent Labrador. The dashed line, AB, separates terranes with anorthosite massifs on the east from ones lacking them on the west and corresponds to the Carthage-Colton-Gatineau-Chibougamau Line. 1-Snowy Mt. and Oregon domes (ca. 1130 Ma); 2-Marcy massif (ca. 1135 Ma); 3-Morin anorthosite and Lac Croche complex (1160±7 Ma); 4-St. Urbain anorthosite (ca. 1070 Ma); 5-Lac St. Jean complex (1148±4 Ma); 6-Sept Isles (1646±2 Ma); 7-8-Havre St. Pierre complex (1126±7 Ma) including the Pentecote (1365±7 Ma) anorthosite; 9-Shabagamo intrusives; 10-Mealy Mts. anorthosite (1646±2 Ma); 11-12-Harp Lake anorthosite (ca. 1450 Ma); 13-Flowers River complex (ca. 1260 Ma); 14-Nain complex (1295 Ma) including Kiglapait intrusive (1305±5 Ma). From McLelland (1989).

As demonstrated by recent U-Pb zircon and Sm-Nd geochronology summarized (table 1) by McLelland and Chiarenzelli (1990) and McLelland et al. (1993), the Adirondack-CMB sector of the Grenville Province contains large volumes of metaigneous rocks that represent recent (i.e., ca. 1400-1200 Ma) additions of juvenile continental crust. These results (figure 4) indicate that the Adirondack-CMB region experienced wide-spread calcalkaline magmatism ca. 1300-1220 Ma. Associated high grade metamorphism has been fixed at 1226±10 Ma by Aleinikoff (pers. comm.) who dated dust air abraded from metamorphic rims on 1300 Ma zircons. Identical rocks, with identical ages, have been described from the Green Mts. of Vermont by Ratcliffe et al. (1991), in northern Ireland by Menuge and Daly (1991), in the Llano uplift of Texas (Walker, 1993) and in the Texas-Mexico belt of Grenville rocks by Patchett and Ruiz (1990). It appears, therefore, that a major collisional-magmatic belt was operative along the present southern flank of the Grenville Province during the interval 1300-1220 Ma and may have been related to the assembly of a supercontinent. More locally, this magmatism and associated metamorphism, represents the Elzevirian Orogeny of the Grenville Orogenic Cycle. as defined by Moore and Thompson (1980). Within the Adirondacks, Elzevirian rocks are represented by 1300-1220 Ma tonalites and alaskites whose distribution is shown in figure 5. The apparent absence of this suite from the central Highlands is believed to be the combined result of later magmatic intrusion and recent doming along a NNE axis. Within the Frontenac-

<u>In</u> Garver, J.I., and Smith, J.A. (editors). Field Trips for the 67th annual meeting of the New York State Geological Association. Union College. Schenectady NY, 1995, p. 205-226.

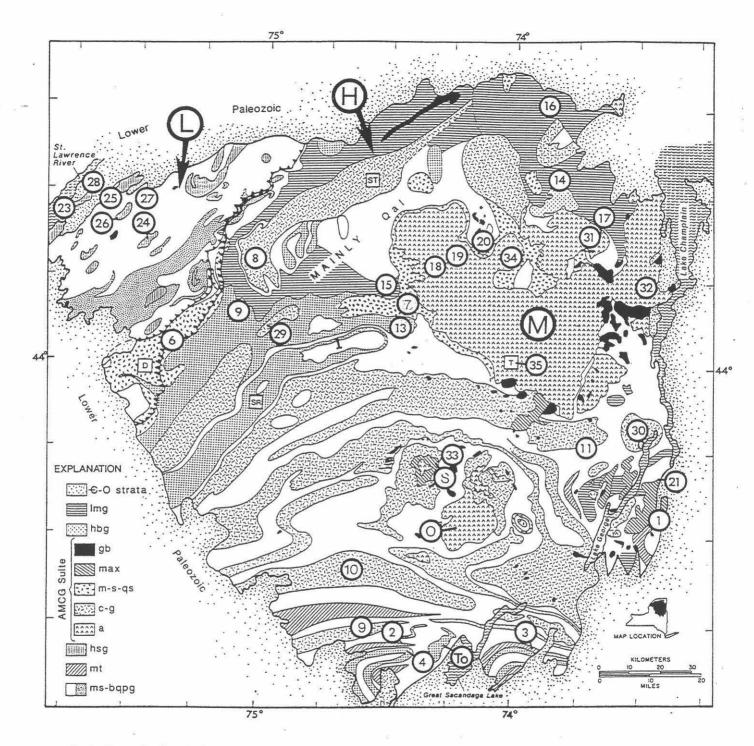


Fig. 2. Generalized geologic map of the Adirondack Highlands (H) and Lowlands (L). The Carthage-Colton Mylonite Zone (CCMZ) is shown with sawteeth indicating directions of dip. <u>Numbers refer to samples listed in Tables 1 and 2</u>. Map symbols: Img=Lyon Mt. Gneiss, hbg=homblende-biotite granitic gneiss, gb=olivine metagabbro, max=mangerite with andesine xenocrysts, a=metanorthosite.m-s-qs=mangeritic-syenitic-quartz-syeniticgneiss.ms=metasediments.bqpg=biotite-quartz-plagioclasegneiss, hsg=Hyde School Gneiss, mt=metatonalitic gneiss. Locality symbols: A=Arab Mt. anticline, C=Carthage anorthosite, D=Diana complex, O=Oregon dome, S=Snowy Mt. dome, ST=Stark complex, SR=Stillwater Reservoir, T=Tahawus, To=Tomantown pluton. From McLelland and Chiarenzelli (1990) and Daly and McLelland (1991).

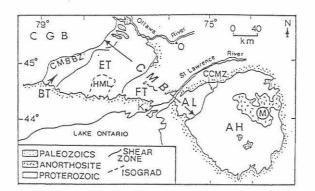


Fig. 3. Southwestern Grenville Province. CMB=Central Metasedimentary Belt, CGB=Central Gneiss Belt, BT=Bancroft Terrane, ET=Elzevir Terrane, FT=Frontenac Terrane, AL=Adirondack Lowlands, HL=Adirondack Highlands, HML=Hastings metamorphic low, K=Kingston, O=Ottawa, CCMZ=Carthage-Colton Mylonite Zone, M=Marcy massif.

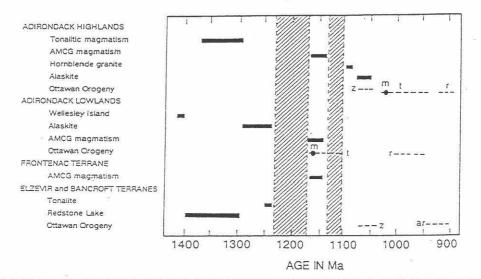


Fig. 4. Chronology of major geological events in the southwestern Grenville Province. z=zircon, t=titanite, m=monazite, r=rutile, ar=Ar/Ar. Diagonal ruling=quiescence. From McLelland and Chiarenzelli (1991).

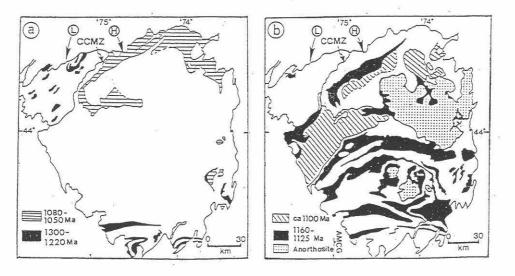


Fig. 5. Chronological designation of Adirondack units. L=Adirondack Lowlands, H=Adirondack Highlands, CCMZ=Carthage Colton Mylonite Zone. From Chiarenzelli and McLelland (1991).

No.	Ac (M	je la)	Location	Sample No.
нісн	LAN	IDS		
Tona	litic	gnei	ss and older charnocki	te
1 1	329	±37	South Bay	AM-8/-12
3 1	336*		Lake Desolation	LDT
4 1	233*		South Bay Canada Lake Lake Desolation Canada Lake	AM-87-13
Mang	eriti	ic an	d charnockitic gneiss	
5 1	155	29	Diana complex	
6 1	147	:10	Stark complex	AM-86-15 AC-85-6
7 1 8 1	125	±10	Tupper Lake Schroon Lake	9-23-85-7
9 1	156	-9	nde granitic gneiss Rooster Hill	AM-85-17
10 1	150	:5	Piseco dome	AM-86-9
11 1	146	±5	Rooster Hill Piseco dome Oswegatchie	AC-85-2
Youn	ger	horn	blende granitic gneiss	
12 1	100	212	Carry Falls Tupper Lake Hawkeye	AM-86-3
13 14	890	±9	Tupper Lake	AM-86-6 AM-86-13
14 1	093	211	Hawkeye	AM-00-13
Alask	itic	gnei	33	111-26-1
15 1	075	±17	Tupper Lake	AM-86-4
			Dannemora Ausable Forks	AM-86-10 AM-86-14
				ANI-00-14
Anor	thos	ite a	nd metagabbro Saranac Lake Saranac Lake	AC-85-85
19 11	154	+20	Saranac Lake	AC-85-7#
20 1	996	:5	Saranac Lake	AC-85-9
Xeno	lith-	bear	ing olivine metagabbro	
21 1	144	:1	ing olivine metagabbro Dresden Station North Hudson	AM-87-11
22 1	057		North Hudson	CGAB**
LOWL	AN	os		
	073	nitic	gneiss	
23 1	415	:5	Weilesley Island	AM-86-16
Alask	itic	anei	33	
24 1	284	:7	Couverneur dome	AC-85-4
25 1	236	:5	Fish Creek	AM-87-9
26 1	230	:33	Hyde School	AC-85-5
Gran	itic	and	syenitic gneiss Edwardsville North Hammond	
27 1	160	29	Edwardsville	AM-87-5
				AM-87-3
HIGH	LAN	10 S/	AMPLES OF SILVER (19	969) ³³
29 1	113	±10	Fayalite granite, Wan	akena
30 1	109	±11	Charnockite, Ticonde	roga
31 1	084	:15	Charnockite, Ticonde Undeformed syenite d Anorthosite pegmatite Metanorite, Snowy Mo	ike. Jay
1 22	060	+10	Metanorite Snowy M	untain dome
34 1	054	=20	Sheared anorthosite	egmatite. Jav
			Magnetite-ilmenite ore	. Tahawus ¹¹
35 1 No 7V \$C	ote: linim ata	Erro from	Metanorite, Snowy Mo Sheared anorthosite p Magnetite-ilmenite ore rs at two sigma. Pb/Pb age, Grant et al (1986). zircon cores,>1113 Ma, te age of >1086 ±5 Ma	air abraded.

Ta	ble 2.:			i	n Ta	ble 1)	ers as
	sample	L (Zircon	a	qe ¹	tow2	
	IRONDACK				2-	1011	
	nalites						
1	:AM87-12	t	1329	÷	36	1403	
	:AM86-12		1307	+	2	1366	
	:LDT	t				1380	
		0					
AM	CG grani	toids					
	:DIA	s	1155	+	4	1430	
	:AM86-15	r	1147	+	10	1495	
7	:AC85-6	m	1134	+	4	1345	
	:AM86-17		1156	+	g	1436	
10	:AM86-9	5 0	1134 1156 1150	-	лс	1346	
20		'n	1700	-	2	2010	
Yo	unger gr	anitoi	da				
13	:AM86-6	ad	1098	+	4	1314	
15	:AM86-4	a	1075	+	17	1576	
10 (repeat)	5	20.0		-	1000-000 (CC - 100)	
		+	.1060			1330	
	repeat)					1373	
<i>v</i>	Lepeac,					20,0	
Me	tasedime	nt					
	:JMCL-1	g	>0	7 7	330	2075	
		2					
Gal	bbro						
	:Ali-1	g	1144	+	7	1331	
بلر ہے		Э	****	1576	¢.		
AD	IRONDACK	LOWLA	NDS				
	llesely						
	:AM86-16			+	6	1440	
	sh Creek						
	:AM87-4		1236	+	6	1210	
	:5/90-5	t					
	de Schoo	0.776					
	:AC85-5		1230	+	33	1351	
	:HS3	ť	1230			1397	
	:HS4		1230	+	33		
	verneur	9	2200	_	55		
	:AC85-5	a	1284	+	7	1525	
		3	1201	-		1.00.0000.000	
EL	ZEVIR TE	RRANE					
	rthbrook						
	38-9	t	125	50		1245	
	zevir	C.	- 64 14			1999 - 1993 - 1993 - 1993 - 1993 - 1993 - 1993 - 1993 - 1993 - 1993 - 1993 - 1993 - 1993 - 1993 - 1993 - 1993 -	
9/1	88-10	t	127	75		1397	8
270	10 10	5	the first of	5		anana 1	

1: U-Pb zircon ages in Ma from McLelland and Chiarenzelli (1990a,b) and Grant et al. (1986); 2: Sm-Nd model ages in Ma (DePaolo 1981) from Daly and McLelland (1991) for the Highlands and McLelland, Daly and Perham (1991) for the Lowlands; L: lithologies, a=alaskite, e=enderbite, g=granite, gd=granodiorite, m=mangerite, p=pelite, s=syenite, t=tonalite, tr=trondhjemite, l=leucogranite, initial digits of sample numbers refer to localities in Fig. 2.

Adirondack region, the Elzevirian Orogeny was followed by 40-50 Ma of quiescence terminated at 1170-1130 Ma by voluminous anorogenic (figure 4) magmatism referred to as the anorthosite-mangeritecharnockite-granite (AMCG) suite. The older ages are characteristic of AMCG magmatism in the Frontenac Terrane (including the Lowlands) while the Highlands commonly exhibit ages of 1150-1130 Ma (figure 5). The large Marcy anorthosite massif (figure 2) and its associated granitoid envelope were emplaced at ca. 1135 Ma (McLelland and Chiarenzelli, 1990). These ages are similar to those determined (Emslie and Hunt, 1990) for the Morin, Lac St. Jean, and several other large massifs farther northeast in the Grenville Province (figure 1). Rocks of similar age and chemistry (i.e., Storm King Granite) have been described within the Hudson Highlands (Grauch and Aleinikoff, 1985). The extremely large dimensions of the AMCG magmatic terrane emphasize its global-scale nature corresponding, perhaps, to supercontinent rifting with the rifting axis located farther to the east. Valley et al. (1990) and McLelland et. al. (1991) have provided evidence that contact, and perhaps also regional, metamorphism accompanied emplacement of hot (1100°C), hypersolvus AMCG magmas. Wollastonite and monticellite occurrences related to thermal pulses from AMCG intrusions occur in proximity to AMCG intrusions (Valley et al., 1990). In the Lowlands and the Canadian sector of the Frontenac Terrane, monazite (table 1., no. 28), titanite, and garnet ages (Mezger et al., 1992) all indicate high temperatures (600-800°C) at ca. 1150 Ma. Rutile ages and Rb/Sr whole rock isochron ages document temperatures not exceeding 400 °C at ca. 1050-1000 Ma.

Following approximately 30 Ma of quiescence (figure 4), the Adirondacks, along with the entire Grenville Province, experienced the onset of the Ottawan Orogeny of the Grenville Orogenic Cycle. Initially the Ottawan Orogeny was represented by 1090-1100 Ma hornblende granites in the northwest Highlands. These rather sparse granites were followed by deformation, high grade metamorphism, and the emplacement of trondhjemitic to alaskitic magnetite-rich rocks (Lyon Mt. Gneiss of Whitney and Olmsted, 1988) in the northern and eastern Adirondacks. The zircon ages of these rocks fall into an interval of 1050-1080 Ma (table 1) which corresponds to the peak of granulite facies metamorphism when crust, currently at the surface, was at 25 km. Accordingly, the alaskitic to trondhjemitic rocks are interpreted as synorogenic to late-orogenic intrusives. They were followed by the emplacement of small bodies of fayalite granite (ca. 1050 Ma) at Wanakena and Ausable Forks (figure 2).

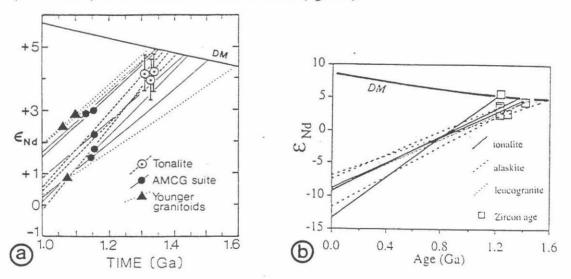


Figure 6. Epsilon-Nd diagrams for orthogneisses of the Adirondack Highlands (A) and Lowlands (B). Symbols fixed by zircon ages.

Sm-Nd analysis (Daly and McLelland, 1991) demonstrates that the emplacement ages of the ca. 1300 Ma tonalitic rocks of the Highlands correspond closely to their neodymium model ages (table 1 and figure 6) indicating that these represent juvenile crustal additions. As seen in figure 6, ϵ_{Nd} evolution curves for AMCG and younger granite suites pass within error of the tonalitic rocks and suggest that the tonalites, together with coeval granitoids, served as source rocks for succeeding magmatic pulses. Remarkably, none of these igneous suites gives evidence for any pre-1600 Ma crust in the Adirondack region and the entire terrain appears to have come into existence in the Middle to Late Proterozoic. Significantly, Sm-Nd

TABLE 3

EA	EARLY CALCALKALINE ROCKS						OLDER ANOROGENIC PLUTONIC ROCKS				
	AM-87-13	TOE		CL-6	AM-86-	17 AM-86	5-1 AC-	35-1 A	M-86-9	AM-86-15	AC-85-2
SiO ₂	65.00	65.68	3	74.63	68.90	71.8	8 73	.72	69.14	67.47	75.17
TiO.	0.75	1.10	3	0.37	0.59	0.5	6 0	.04	0.89	0.72	0.20
Al ₂ O ₃ FeO	15.10	14.97		14.22	14.50				13.78	15.12	12.63
FeO	Nd	No		Nd	2.16			.87	2.83	3.34	1.11
Fe ₂ O ₃ MnO	6.03	6.79		1.53	1.1	0.9		.11	1.82	1.59	1.07
MnO	0.10	0.08		0.04	0.02			.01	0.04	0.10	0.02
MgO	0.46	1.10		0.55	0.84			.20	0.45	0.51	0.19
CaO	2.71	2.56		1.66	2.3	1.8		.85	2.26	2.57	0.88
Na ₂ O K ₂ O	4.10 5.13	2.80 4.51		3.56 4.26	3.06 4.18			.71	3.07	3.41	2.99
P ² O	0.10	0.5		0.10	0.24			.42 .01	4.91 0.23	5.18 0.19	5.49 0.04
P ₂ O ₅ LOI	0.39	0.74		0.10	0.40			.17	0.19	0.39	0.17
Σ	99.87	100.90		99.42	99.63		- CLD	and the second se	00.59	99.96	<u>Utat</u>
Ba(ppm)	1230	71	0	510	68	0 6	60 1	100	736	810	442
Rb (ppm)	100	9	7	170	16	0 2	00	406	81	128	230
Sr (ppm)	260	23		260	20		30	26	211	215	99
Y (ppm)	70		0	37			10	321	60	71	77
Nb (ppm)	20	1		17			30	15	19	21	15
Zr (ppm)	790	34	5	160	27	0 6	70	118	538	546	284
				YOUNG	GER ANO	ROGENIC P	LUTONIC	ROCKS			
	AC-85-6	AC-85-1	IO A	M-86-7	WPG	SLC	AM-87	-9 AN	N-86- 8	AM-87-10	
SiO ₂	62.15	54.94	6	58.50	69.20	60.64	61.0	5 6	0.94	62.14	
TiO ₂	0.88	1.58		0.68	0.51	1.14	0.7		1.39	0.36	
Al ₂ Ó ₃ FeO	16.40	14.87		20.32	13.90	15.27	15.9		5.91	12.35	
FeÔ	3.96	10.25	5	2.81	3.1	9.28	4.6		6.51	10.32	
Fe ₂ O ₃ MnO	1.49	2.80)	0.43	1.34	1.77	2.1	0	1.02	1.7	
MnÕ	0.09	0.24	Ł	0.01	0.05	0.19	0.0		0.14	0.01	
MgO	1.06	0.96		1.47	0.52	0.74	1.6	4	1.70	0.83	
CaO	3.27	5.52		6.16	2.03	3.97	3.6		4.53	3.65	
$\frac{Na_2O}{K_2O}$ $\frac{P_2O_5}{LOI}$	4.81	3.48		5.02	3.02	3.34	3.4		3.55	6.05	
K ₂ O	5.13	3.83		3.35	5.48	3.70	4.7		3.86	1.26	
P205	0.30	0.65		0.32	0.11	0.31	0.4		0.46	0.09	
LOI	0.41	0.37		0.43	0.39	0.01	0.9		0.37	0.67	
Σ	99.95	99.43	\$	99.50	99.65	100.46	99.6	3 10	0.38	99.24	
Ba(ppm)	850	62		Nd	1279	823		Id	1100	Nd	
Rb (ppm)	106 335	4 36		Nd Nd	124	87		ld.	83	29	
Sr (ppm) Y (ppm)	335 60	30 5		Nd	184 48	215 121		id Id	410 110	180 63	
Nb (ppm)	21	1		Nd	14	38		ſd	25	79	
Zr (ppm)	464	43		Nd	382	647		Id	1200	309	
ar (pp.ii)			-		002		•		1200		2
			YOUNGE	R GRANT	TIC ROCK	s		LATE	LEUCOGH	RANITIC R	OCKS
	AM-86-3	AM-86-6	NO-Fo1	AM-86-13	AM-87-6	GHA	AM-86-11	AM-87-7	AM-86-4	AM-86-10	AM-86-14
SiO ₂	68.62	68.05	71.75	76.30	69.00	73.2	69.98	67.80	70.01	69.05	72.39
TiO	0.48	0.55	0.41	0.18	1.43	0.35	0.46	0.42	0.69	0.57	0.38
ALO,	14.37	14.67	13.49	11.64	12.12	13.1	12.37	15.76	12.43	13.06	12.63
Al ₂ O ₃ FeO	3.01	3.51	2.39	1.13	4.94	0.84	5.13	1.2	4.23	3.50	1.6
Fe ₂ O ₃ MnO	0.93	1.18	1.12	0.61	1.16	2.1	1.11	2.8	1.5	1.42	4.13
MnO	0.06	0.07	0.05	0.01	0.02	0.02	0.14	0.03	0.03	0.01	0.03
MgO	0.49	0.45	0.11	0.01	0.67	0.33	0.08	0.56	0.01	0.17	0.29
CaO	1.99	1.81	1.43	0.45	0.75	1.55	1.25	2.35	0.94	0.35	1.07
Na ₂ O	3.71	3.81	2.99	3.32	2.79	4.16	3.99	3.71	1.92	1.08	6.63
K ₂ O P ₂ O ₅	5.67	5.61	5.79	5.22	6.50	4.01	4.91	4.91	8.34	9.64	0.52
P205	0.13	0.12	0.07	0.03	0.17	0.07	0.04	0.13	0.17	0.12	0.70
LÒI ̈ Σ	<u>0.40</u> 99.86	<u>0.58</u> 100.41	<u>0.5</u> 100.00	<u>0.30</u> 99.20	<u>0.25</u> 99.80	<u>0.39</u> 100.3	<u>0.21</u> 99.67	<u>0.31</u> 99.98	<u>0.23</u> 100.50	<u>0.41</u> 99.38	<u>0.10</u> 100.47
Ba(ppm)	861	715	692	Nd	1014	1249	160	Nd	840	290	98
Rb (ppm)	161	148	182	188	214	178	190	Nd	315	330	16
Sr (ppm)	209	240	115	132	303	211	20	Nd	73	60	42
Y (ppm)	65	62	72	157	35	86	120	Nd	66	75	117
Nb (ppm)	20	20	25	29	17	19	30	Nd	18	23	27
Zr (ppm)	394	542	595	392	507	338	1230	Nd	414	600	786

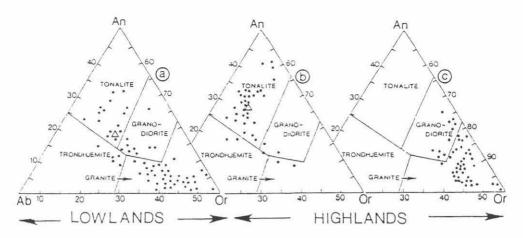


Figure 7. Plots of normative albite (Ab)-anorthite (An)-orthoclase (Or) for (a) Hyde School Gneiss, (b) Highlands tonalites, and (c) Tomantown pluton. Open triangles give average values for tonalitic samples. Definition of fields due to Barker (1979).

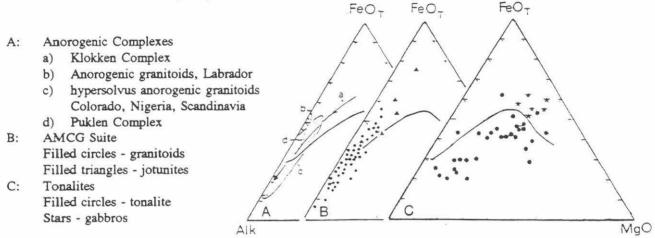


Figure 8. AFM variation diagrams for A) anorogenic complexes, B) AMCG suite, C) Highlands tonalites and associated gabbro (see McLelland 1991 for sources).

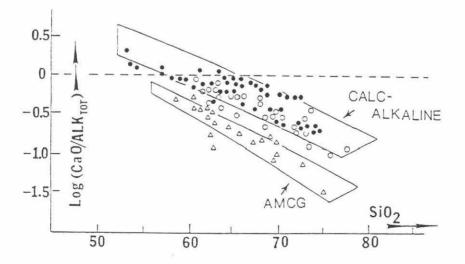


Figure 9. Calcalkali ratio vs. weight percent for AMCG granitoids (triangles), tonalites (closed circles) and Tomantown pluton granitoids (open circles).

analysis for the ca. 1230-1300 Ma tonalitic to alaskitic Hyde School Gneiss at the Lowlands (table 1, figure 6) demonstrates that it has model neodymium ages and ϵ_{Nd} values similar to Highland tonalites (McLelland et al., 1993). These results are interpreted to reflect the contiguity of the Highlands and Lowlands at ca. 1300 Ma. Given this, the Carthage-Colton Mylonite Zone is interpreted as a west-dipping extensional normal fault that formed during the Ottawan Orogeny in response to crustal thickening by thrust stacking (McLelland et al., 1993). East dipping extensional faults of this sort and age have been described by van der Pluijm and Carlson (1989) in the Central Metasedimentary Belt. Motion of this sort along the Carthage-Colton Mylonite Zone would help to explain the juxtaposition of amphibolite and granulite facies assemblages across the zone. A downward displacement of 3-4 km would satisfactorily explain the somewhat lower grade of the Lowlands terrane.

PETROLOGIC CHARACTERISTICS OF THE PRINCIPAL ROCK TYPES IN THE ADIRONDACKS

The following discussion is divided into igneous and metasedimentary sections. Whole rock analyses for granitoids are given in table 2 while those for anorthositic and gabbroic rock appear in table 4.

Igneous Rocks

Tonalites and related granitoids. Typical whole rock chemistries for these rocks are shown in figures 7-9. Figure 8 shows the normative anorthite (An)-albite (Ab)-orthoclase (Or) data for these rocks and compares them to similar rocks in the Lowlands. AFM plots are given in figure 8 and calc-alkali index versus silica plots in figure 9; both figures illustrate the strongly calcalkaline nature of the Highland tonalite to granitoid suite. The tonalitic rocks, which will be visited at Stop 1, outcrop in several belts within the southern and eastern Adirondacks. In the field they can be distinguished from, otherwise similar, charnockitic rocks by the white alteration of their weathered surfaces and the bluish grey on fresh surfaces. A distinctive characteristic is the almost ubiquitous presence of discontinuous mafic sheets. These have been interpreted as disrupted mafic dikes coeval with emplacement of the tonalites. Associated with the tonalitic rocks are granodioritic to granitic rocks containing variable concentrations of orthopyroxene.

AMCG Suite. Within the Adirondack Highlands AMCG rocks are widely developed and abundantly represented in the Marcy massif as well as the Oregon and Snowy Mt. Domes. The chemistry of granitoid (mangeritic to charnockitic) facies of these rocks is given in Table 2 and figures 9 and 10, both for the older as well as the younger anorogenic plutonic rocks. As shown in figure 9, the AMCG rocks have calcalkali-silica trends that are distinctly different than those shown by the tonalitic suites. McLelland and Whitney (1991) have shown that the AMCG rocks exhibit anorogenic geochemical characteristics and constitute bimodal magmatic complexes in which anorthositic to gabbroic cores are coeval with, but not related via fractional crystallization to, the mangeritic-charnockitic envelopes of the AMCG massifs (i.e., Marcy massif, figure 2). Bimodality is best demonstrated by the divergent differentiation trends (figure 11) of the granitoid members on the one hand and the anorthositic-gabbroic rocks on the other (Buddington, 1972). Eiler and Valley (pers. comm.) report that 8¹⁸O values for AMCG granitoids are magmatic in origin and demonstrate that these rocks are related by fractional crystallization and were metamorphosed under vapor-absent conditions. Anorthositic members of the AMCG suite have distinctly different 818O values. The extreme low-SiO₂, high-iron end members of the anorthosite-gabbro family will be seen at Stop 10 and are believed to represent late liquids developed by plagioclase fractionation under conditions of low oxygen fugacites (i.e., dry, Fenner-type trends). Associated with these are large magnetite-ilmenite deposits which will be visited at Sanford Lake.

Younger Hornblende Granitic Rocks. The distribution of these rocks is shown in figure 5a, and their ages are given in table 1. An example of these rocks will not be visited. In the field these rocks consist of medium grained, pink, streaky granitic rocks containing hornblende and minor biotite. They are difficult to distinguish from the granitic facies of the AMCG suite. As pointed out by Chiarenzelli and McLelland (1991), their restriction to the northwestern Highlands is intriguing but not yet understood.

Alaskitic and Leucogranitic Rocks. The distribution of these distinctive rocks is shown in figure 5a, and their geochronology is summarized in table 1. An example of these rocks will not be visited. They consist principally of pink quartz-mesoperthite gneiss commonly with magnetite as the only dark phase. A less voluminous, but important, trondhjemitic facies is also common and is commonly associated with

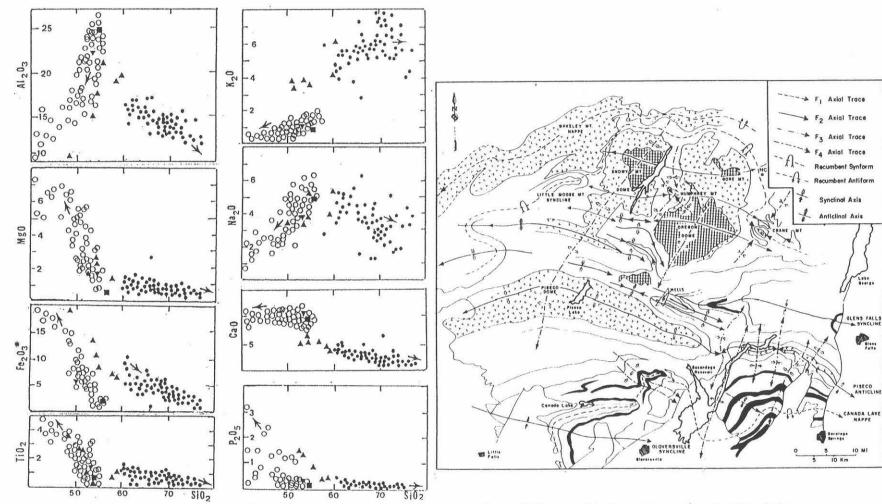
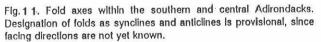


Fig. 10. Harker variation diagrams or AMCG rocks of the Marcy massif. Open circles=anorthositic suite, filled circles=granitoid suite, upright triangles=mixed rocks, inverted triangles=Whiteface facles, square=Marcy facles. Arrows indicate differentiation trends.



low-Ti magnetite deposits in the unit. Granitic facies also occur within this group which, together, constitutes the Lyon Mt. Gneiss (Whitney and Olmsted, 1989). U-Pb zircon ages of 1080-1050 Ma for the alaskites are interpreted as dating emplacement, and, since this time interval corresponds to granulite facies metamorphism at 25 km, the Lyon Mt. Gneiss is interpreted as intrusive (Chiarenzelli and McLelland, 1991). This is in contrast to Whitney and Olmsted (1989) who have interpreted the Lyon Mt. Gneiss as a metamorphosed series of altered acidic volcanics. This issue is discussed in detail in the text for Stop 12.

Olivine Metagabbro. Numerous bodies of tholeiitic metagabbros are scattered throughout the Adirondacks and are especially abundant near the anorthosite massifs with which they are coeval. Most of these bodies are coronites whose evolution has been discussed by McLelland and Whitney (1980) but which will not be visited on this trip.

Metasedimentary Rocks. Within the southern and eastern Adirondacks the metasedimentary sequence is dominated by quartzites and metapelites with marbles being virtually absent. The major quartzite of the southern region is exceptionally pure and comprises an 1000 m-thick unit. Of even greater extent, as well as thickness, are garnet-biotite-quartz-oligoclase \pm sillimanite gneisses (referred to as kinzigite) together with sheets, pods, and stringers of white, garnetiferous anatectite. The common presence of hercynitic spinel supports an anatectic origin for the leucosomes. Kinzigitic rocks grade into khondalites as sillimanite and garnet increase at the expense of biotite.

In contrast to the southern and eastern Adirondacks, the central and northern Adirondacks contain only sparse kinzigite, and metasediments are principally represented by synclinal keels of marble and calcsilicate with minor quartzite (Stop 15). It is possible that the change from carbonate to pelitic metasediments corresponds to an original shelf to deep water transition, now largely removed by intrusion, doming, and erosion.

STRUCTURAL GEOLOGY

The Adirondacks region is one of intense ductile strain, essentially all of which must postdate the ca. 1150 Ma AMCG suite which is involved in each of the major phases of deformation, i.e., the regional strain is associated with the Ottawan Orogeny. Earlier Elzevirian fabric may be present and rotated into parallelism. Here we describe the structure of the southern Adirondacks which is best known and representative of the entire region. A complete set of references is given in McLelland and Isachsen (1986).

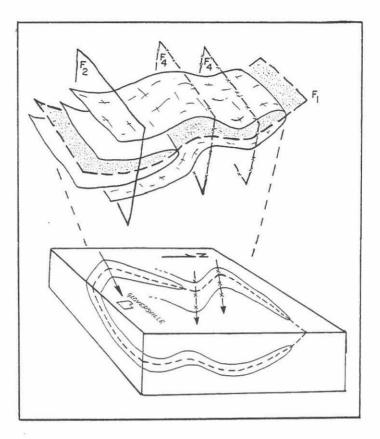
As shown in figures 2 and 11, the southern Adirondacks are underlain by very large folds. Four major phases of folding can be identified and their intersections produce the characteristic fold interference outcrop patterns of the region (figure 11). The earliest recognizable map-scale folds (F_1) are exceptionally large isoclinal recumbent structures characterized by the Canada Lake, Little Moose Mt., and Wakely Mt. isoclines, whose axes trend E-W and plunge 10-15° about the horizontal. The Little Moose Mt. isocline is synformal and the other two are antiformal, and suspected to be anticlinal, but the lack of any facing criteria precludes any age assignments. All of these structures fold an earlier tectonic foliation consisting of flattened mineral grains of unknown age and origin. An axial planar cleavage is well developed in the Canada Lake isocline, particularly in the metapelitic rocks.

 F_2 -folds of exceptionally large dimensions trend E-W across the region and have upright axial planes (figure 11). They are coaxial with the F_1 folds suggesting that the earlier fold axes have been rotated into parallelism with F_2 and that the current configurations of both fold sets may be the result of a common set of forces. An intense ribbon lineation defined by quartz and feldspar rods parallels the F_2 -axes along the Piseco anticline, Gloversville syncline, and Glens Falls syncline and documents the high temperatures, ductile deformation and mylonitization that accompanied the formation of these folds. Large NNE trending upright folds (F_3) define the Snowy Mt. and Oregon domes (figure 11). Where the F_3 folds intersect F_2 axes structural domes (i.e., Piseco dome) and intervening saddles result. A late NW-trending fold set results in a few F_4 folds between Canada Lake and Sacandaga Reservoir (figure 11).

Kinematic indicators (mostly feldspar tails) in the area suggest that the dominant displacement in the region involved motion in which the east side moved up and to the west (McLelland, 1984). In most instances this implies thrusting motion, however, displacement in the opposite sense has also been

Fig. 12. Block diagram showing how interference between F_1 , F_2 , and F_4 fold sets produce the outcrop pattern of the F_1 Canada Lake isocline. the axial plane of the F_1 fold is stippled and its fold axis plunges 10-15° to the southeast. The city of Gloversville is shown.

22



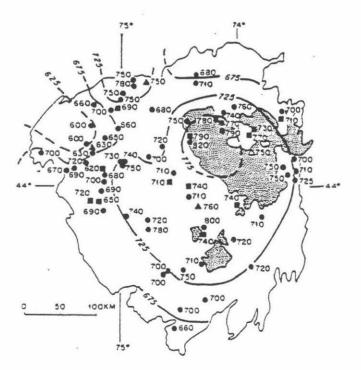


Fig. 13. Metamorphic temperatures, in °C, after Bohlen and others (1985). Temperatures from coexisting feldspars (filled circles); magnetite-ilmenite (squares); calcite-dolomite (filled triangles); and akermanite (open triangle). Stippled area: anorthosite.

documented. This suggests that relative displacement may have taken place in both senses during formation of the indicators.

METAMORPHISM

Figure 12 shows the well known pattern of paleoisotherms reported by Bohlen et al. (1985). paleotemperatures have been established largely on the basis of two-feldspar geothermometry but (Fe, Ti)oxide methods have also been used and, locally, temperature-restrictive mineral assemblages have been employed (Valley et al., 1990). The bull's eye pattern of paleoisotherms, centered on the Marcy massif, is believed to result from late doming of the massif. Paleopressures show a similar bull's eye configuration with pressures of 7-8 kbar decreasing outward to 6-7 kbar away from the massif and reaching 5-6 kbar in the Lowlands (Bohlen et al., 1985). The P,T pattern of figure 12 is interpreted as reflecting peak metamorphic conditions, although microtextures suggest that some retrogression exists. Generally, the P,T conditions of the Adirondack are those of granulite facies metamorphism, and most commonly correspond to the hornblende-clinopyroxene-almandine subfacies of the high-pressure range of the granulite facies. These conditions must have been imposed during the Ottawan Orogeny since they affect rocks as young as 1050 Ma. The identification of ca. 1050-1060 Ma metamorphic zircons by McLelland and Chiarenzelli (1990) fixes the time of peak metamorphic conditions and corresponds well with garnet and titanite U-Pb ages of ca. 1050-1000 Ma in the Highlands (Mezger et al., 1992). Rb-Sr whole rock isochron ages of ca. 1100-1000 Ma also reflect Ottawan temperatures and fluids. Despite the high-grade, regional character of the Ottawan Orogeny, the preservation of foliated garnet-sillimanite xenoliths in an 1147 ± 4 Ma metagabbro (McLelland et al., 1987), and the report of several 1150 Ma U-Pb garnet ages (Mezger et al., 1992), reveals that earlier assemblages from the Elzevirian and AMCG metamorphic pulses managed to survive locally. The dehydrating effects of these high temperature events, as well as the anhydrous nature of the AMCG rocks themselves, are thought to be responsible for creating a water-poor terrane throughout the Adirondack Highlands prior to the Ottawan Orogeny which appears to have proceeded under generally vapor-absent conditions (Valley et al., 1990).

The present depth to the Moho beneath the Adirondack Highlands is 35 km (Katz, 1955; Hughes and Luetgert, 1992). Since metamorphic pressures of 7-8 kbar correspond to 20-25 km depth of burial, it follows that during Ottawan metamorphism the Adirondack region consisted of a double thickness of continental crust, and this portion of the Grenville orogen may have corresponded to a Himalayan-type collisional margin at 1050-1080 Ma. Bohlen et al. (1985) proposed a counterclockwise P-T-t path for the Ottawan Orogeny, including an almost isobaric cooling history. If this is correct, the necessary magmatic component of heat may have been derived from 1130-1150 Ma gabbroic magmas that were ponded at the base of the lithosphere during the AMCG magmatism. Upward transfer of this heat by <u>conduction</u> would require 80 Ma to reach the surface (Emslie and Hunt, 1990) and would, therefore, have been present in the crust during the height of the Ottawan Orogeny. Granitic rocks of the ca. 1050 Ma Lyon Mt. Gneiss may have helped to transport this thermal energy.

4

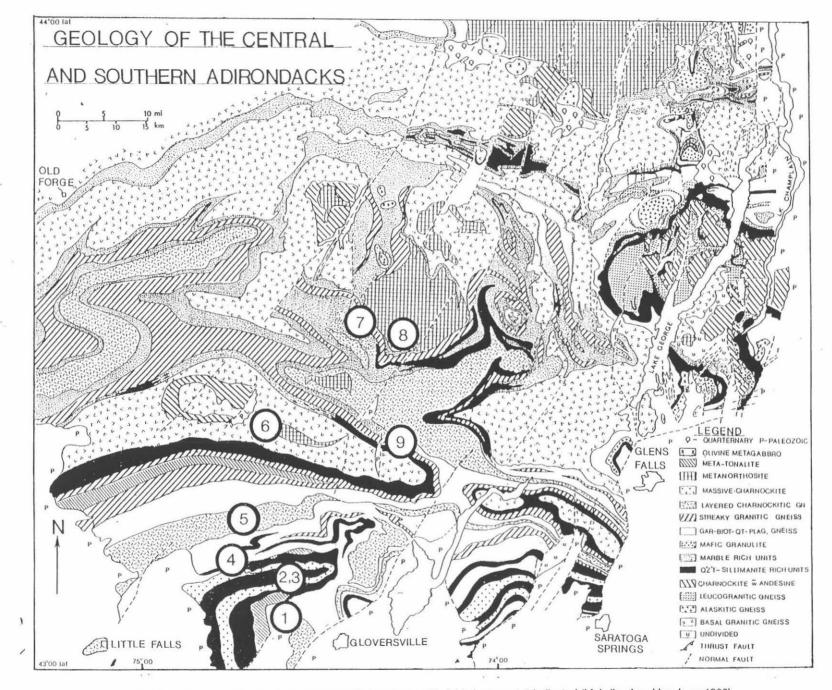


Fig. 13. Geologic map of the southern and central Adirondacks with field trip stops 1-9 indicated (McLelland and Isachsen 1986).

217

ROAD LOG (See fig. 18 for stop locations)

	CUMULATIV	'E MILES FROM	
	MILEAGE	LAST POINT	ROUTE DESCRIPTION
4		0	Junction of Willie Road, Peck Hill Road, and NY Rt. 29A
	1.3	1.3	Mud Lake to northeast of NY Rt. 29A
	1.8	1.5	Peck Lake to Northeast of NY Rt. 29A
	3.6	1.8	STOP 1. Peck Lake Fm.

STOP 1.

This exposure along Rt. 29A just north of Peck Lake is the type locality of the sillimanitegarnet-biotite-quartz-feldspar gneisses (kinzigites) of the Peck Lake Fm. in addition, there are exposed excellent minor folds of several generations. Note that the F_1 folds rotate an earlier foliation. The white quartzo-feldspathic layers in the kinzigites consist of quartz, two feldspars, and garnet and ar believed to be anatectic and have been folded by F_1 indicating pre- F_1 metamorphic events. Typical whole rock compositions are shown below. Spinel has been found enclosed in garnets at this outcrop. The similarity of the Peck Lake Fm. to the Major Paragneiss of the Lowlands suggests that the Adirondacks were contiguous at the time of deposition of the rocks. Compositions of Representative Leucosome AND

COMPOSIT		HOST ROO	СК	Selected (CLASTICS		
	Leucosome		Host Rock		Average Greywacke ^a	Average PC Slate ^b	Average Slate ^c
	LLI	9-17-2A	10-29-1B	9-11-4B	$(\Sigma = 23)$	$(\Sigma = 33)$	$(\Sigma = 36)$
SiO ₂	75.61	74.60	68.04	64.24	64.70	56.30	60.64
Al ₂ O ₃	13.75	13.49	13.93	16.16	14.80	17.24	17.32
TiO ₂	.02	.19	.86	.90	.50	.77	.73
Fe ₂ O ₃	.51	. 1.47	6.08	7.44 .	4.10	7.22	4.81
MgO	.11	.54	1.45	1.57	2.20	2.54	2.60
CaO	.36	1.64	1.65	3.41	3.10	1.00	1.20
Na ₂ O	2.19	3.25	2.84	3.20	3.10	1.23	. 1.20
K ₂ Ô	6.82	4.69	3.27	2.92	1.90	3.79	3.69
MnO	.02	.04	.06	.09	.10	.10	
P2Os	.09	.08	.18	.17	.20	.14	
LOI	.31	.25	.66	.66	2.40	3.70	4.10
TOTAL	99.78	100.24	99.80	99.76	101.00	98.70	98.00

6.1	2.5	Junction NY Rt. 29A and NY Rt. 10
8.0	1.9	Nick Stoner's Inn on west side of NY Rt. 29A-10
8.6	.6	STOP 2. Irving Pond Fm., .5 mile north of Nick Stoner's
		Inn, Canada Lake. Very near hinge line of F ₁ Canada Lake
		isocline.

STOP 2.

The outer portion of the Irving Pond Fm. is exposed in low cuts along the east side of Rt. 29A just prior to the crest in the road heading north.

At the southern end of the cut typical, massive quartzites of the Irving Pond are seen. Proceeding north the quartzites become "dirtier" until they develop sillimanite-garnet-biotitefeldspar (kinzigites) layers along with quartzite. At the northern end of the cut, and approximately on the Irving Pond/Canada Lake Fm. contact there occurs an excellent set of F_1 minor folds. Polished slabs and thin sections demonstrate that these fold an earlier foliation defined by biotite flakes and flattened quartz grains.

At the southern end of the outcrop dark, fine grained metadiabase sheets crosscut the quartzite. Near the telephone pole erosional remnants of diabase appear to truncate approximately horizontal foliation in the quartzite suggesting that the diabase was emplaced after an early metamorphism. At the north end of the cut a diabase sheet of variable thickness is folded in the F_1 fold. The folding is interpreted as Ottawan, the diabase as AMCG in origin, and the early foliation as Elzevirian. This is consistent with the presence of quartzite xenoliths in the ca. 1300 Ma tonalites.

The Irving Pond Fm. is the uppermost unit in the lithotectonic sequence of the southern Adirondacks. Its present thickness is close to 1000 meters, and it is exposed across strike for approximately 4000 meters. Throughout this section massive quartzites dominate.

8.8 .2 STOP 3. Canada Lake Charnockite (>1233 Ma, table 1, sample AM-87-13. Now fixed at 1251±43)

STOP 3.

Large roadcuts expose the type section of the Canada Lake charnockite. Lithogically the charnockite consists of 20-30% quartz, 40-50% mesoperthite, 20-30% oligoclase, and 5-10% mafics. The occurrence of orthopyroxene is sporadic. These exposures exhibit the olive-drab coloration that is typical of charnockites. Note the strong foliation in the rock. Farther north along the highway there are exposed pink leucogranitic variants of this unit. The chemical composition of these is given in table 3 (ab-6). The whole rock chemistry of the charnockitic phase is similar to AM-86-17 in table 3. The lateral continuity of the Canada Lake is striking (fig. 2) but the presence of xenoliths reveals an intrusive origin.

10	1.2	STOP 4. Royal Mt. Tonalite (>1301 Ma, table 1, sample
		AM-86-12, now fixed at 1307±2 Ma).

STOP 4.

Steep roadcuts, exposed across from the Canada Lake Store, expose typical examples of the early tonalitic rocks that occur within the southern and eastern Adirondacks and that manifest the presence, throughout the region, of collisional magmatic arcs of calcalkaline chemistry that existed along the eastern margin of Laurentia from ca. 1400-1200 Ma. Amalgamation of these arcs culminated in the Elzevirian Orogeny at ca. 1250-1220 Ma.

The whole rock chemistry of the tonalitic rocks is given in table 3 and important chemical trends are portrayed in figures , , and . Figure 7 shows the ϵ_{Nd} characteristics of these rocks and emphasizes their petrologically juvenile character, i.e., they are not derived from any crustal rocks with long-term crustal residence but are essentially mantle derived (including derivation from melting of basaltic rock derived from the mantle at ca. 1300-1400 Ma). The ϵ_{Nd} characteristics are compared with those from Lowland tonalites and granitoids of similar age, and the similarity suggests that they are essentially the same, strongly suggesting contiguity across the entire Adirondacks at that time (~1300 Ma).

A disrupted layer of amphibolitic material runs down the outcrop to road level at the east end of the outcrop. This, and other mafic sheets in the outcrop, are interpreted as dikes an sheets coeval with the tonalite. In the eastern Adirondacks it has been possible to document mutually crosscutting relationships between these rock types. Also documented there are xenoliths of kinzigitic rock in the tonalites. Within the southern Adirondacks xenoliths of quartzite similar to the Irving Pond Fm. have been found in the tonalite.

11.8	1.8	Pine Lake, Junction NY Rt. 29A and NY Rt. 10. Proceed
		north on NY Rt. 10.
17.5	5.7	STOP 5. Rooster Hill megacrystic gneiss at the north end of
		Stoner Lake (1156±8 Ma, table 1, sample AM-86-17).

STOP 5.

This distinctive unit belongs to the AMCG suite and is widespread in the southern Adirondacks. Here the unit consists of a monotonous series of unlayered to poorly layered gneisses characterized by large (1-4") megacrysts of perthite and microcline perthite. For the most part these megacrysts have been flattened in the plane of foliation, however, a few megacrysts are situated at high angles to the foliation and show tails. The groundmass consists of quartz, oligoclase, biotite, hornblende, garnet, and occasional orthopyroxene. An igneous rock analogue would be monzonite to quartz-monzonite (see table 3 for chemical composition) and the presence of orthopyroxene makes the rock mangeritic to charnockitic.

The contacts of the Rooster Hill megacrystic gneiss are everywhere conformable, but the presence of xenoliths of kinzigite indicate its intrusive nature. Rocks such as the Rooster Hill are interpreted as derived from melting of ca. 1300 Ma tonalitic and lower crustal granitoid rocks with heat derived from large AMCG gabbroic intrusions that would ultimately differentiate to anorthosite. This suggestion is consistent with the ϵ_{Nd} trends of AMCG and tonalitic rocks in figure 6a and with the REE distributions shown in figure 14, where it appears that melting of tonalite so as to leave a plagioclase-rich residue can give the AMCG REE-trends.

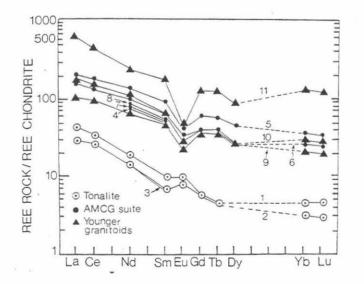


Fig. 14. Chondrite normalized REE concentrations for the Adirondack highlands. Numbers refer to samples in table 1 of Daly and McLelland (1991).

20.0	2.5	Low roadcut in kinzigites.
21.4	1.4	Avery's Hotel on west side of NY Rt. 10
22.5	1.1	Long roadcuts of pink quartzofeldspathic gneisses and metasediments of intruded metagabbro and anorthosite metagabbro. The igneous rocks are believed to belong to the AMCG suite.
23.6	1.1	Roadcut of anorthositic metagabbro and metanorite of AMCG suite.
23.9	.3	Roadcut on west side of highway shows excellent examples of anorthositic gabbros intrusive into layered pink and light green quartzofeldspathic gneisses.
24.0	.1	Pink granitic gneiss of AMCG suite intruded by anorthositic AMCG gabbros and gabbroic anorthosites. Large boudin of calcsilicate in granite.
24.3	.3	Roadcuts of quartzites and other metasediments of the Sacandaga Fm. Mezger (1990) obtained a U-Pb garnet age of ca. 1154 from these rocks.
31.0	5.7	Red-stained AMCG quartzofeldspathic gneisses that have been faulted along NNE fractures.
31.5	.5	Junction of NY Rt. 10 and NY. Rt. 8. End Rt. 10. Turn east on NY Rt. 8.
32.0	.5	STOP 6. Core rocks of the Piseco anticline (1150±5 Ma, table 1, sample AM-86-9).

STOP 6.

This stop lies along the hinge line of the F_2 Piseco anticline near its domical culmination at Piseco Lake. The rocks here are typical of the granitic facies of quartzofeldspathic gneisses such as occur in the Piseco anticline and in other large anticlinal structures, for example Snowy Mt. dome, Oregon dome.

The pink "granitic" gneisses of the Piseco anticline do not exhibit marked lithologic variation. Locally grain size is variable and in places megacrysts seem to have been largely grain size reduced and only a few small remnants of cores are seen. The open folds at this locality are minor folds of the F_2 event. Their axes trend N70W and plunge 10-15° SE parallel to the axis of the Piseco anticline.

The most striking aspect of the gneisses in the Piseco anticline is their well-developed lineation. This is expressed by rod, or pencil-like, structures which are clearly the result of ductile extension of quartz and feldspar grains in a granitic protolith. The high temperature, grain size reduction that has occurred results in a mylonite. Where recognizable, early F_1 isoclinal fold axes parallel the lineation.

These rocks are similar in age and chemistry to other AMCG granites and are considered to be part of that suite.

Smooth outcrops of Piseco Core rocks showing exceptionally strong mylonitic ribbon lineations.

43.5	11.5	Junction NY Rt. 8 and NY Rt. 30 in Speculator. Head
		southeast on NY Rt. 8-30.
47	3.5	STOP 7. Northern intersection of old Rt. NY 30 and new
		Rt. NY 30, 3.3 miles east of Speculator, New York.

STOP 7.

Typical Adirondack marble is exposed in roadcuts on both sides of the highway. These exposures show examples of the extreme ductility of the carbonate-rich units. The south wall of the roadcut is particularly striking, for here relatively brittle layers of garnetiferous amphibolite have been intensely boudinaged and broken. The marbles, on the other hand, have yielded plastically and flowed extensively during the deformation. As a result, the marble-amphibolite and marble-charnockite relationships are similar to those that would be expected between magma and country rock. Numerous rotated, angular blocks of amphibolite and charnockite are scattered throughout the marble in the fashion of xenoliths in igneous intrusions. At the eastern end of the outcrop tight isoclinal folds of amphibolite and metapelitic gneisses have been broken apart and rotated. The isolated fold noses that remain "floating" in the marble have been aptly termed "tectonic fish". The early, isoclinal folds rotate on earlier foliation. The garnetiferous amphibolites have typical igneous compositions and are interpreted as flows or sills.

Near the west end of the outcrop a boudin of charnockite is well exposed. McLelland and others (1987) have presented evidence that boudin represents a local example of charnockitization by carbonic metamorphism. However, granites of similar composition outside the marble do not develop orthopyroxene, demonstrating the local nature of the process and the limited permeation of the fluid phase.

Exposed at several places in the roadcut are crosscutting veins of tourmaline and quartz displaying a symplectic type of intergrowth. Other veins include hornblende- and sphene-bearing pegmatites.

Almost certainly these marbles are of inorganic origin. No calcium carbonate secreting organisms appear to have existed during the time in which these carbonates were deposited (>1200 Ma ago). Presumably the graphite represents remains of stromatolite-like binding algae that operated in shallow water, intertidal zones. This is consistent with the presence of evaporitic minerals, such as gypsum, in Lowland marbles.

At the eastern end of the outcrop coarse diopside and tremolite are developed in almost monomineralic layers. Valley et al. (1983) showed that the breakdown of almost Mg-pure tremolite to enstatie, diopside, and quartz in these rocks requires low water activity at the regional P,T conditions. Similarly, the local presence of wollastine requires lowering of CO_2 activity, presumably by H_2O . These contrasts demonstrate the highly variable composition of the fluid phase and are consistent with a channelized fluid phase within a largely fluid-absent region.

47.5	.5	Extensive roadcuts in lower part of marble. Quartzites, kinzigites, and leucogneisses dominate. Minor marble and calcsilicate rock is present.
47.9	2.5	Large roadcuts in well-layered, pink quartzofeldspathic gneisses with subordinate amphibolite and calcsilicate rock. The layering here is believed to be tectonic in origin, and the granitic layers represent an intensely deformed granite. The calcsilicate layers may be deformed xenoliths.

49.0

1.1

STOP 8. One half mile south of southern intersection of old Rt. 30 and with new Rt. 30. Anorthositic rocks on the SW margin of the Oregon Dome.

STOP 8.

On the west side of the highway a small roadcut exposes typical Adirondack anorthosite and related phases.

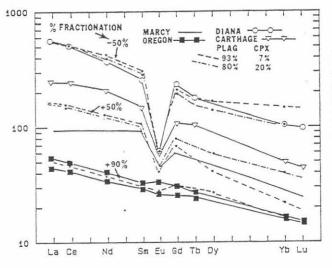


Fig. 15. Chondrite normalized REE concentrations for several Adirondack ferrogabbroic occurrences. Percentage fractionation of plagioclase and clinopyroxene are shown for a starting composition given by Carthage ferrogabbro (trianges). The Diana occurrence corresponds to sheets of breccia-bearing mafic material referred to by Buddington (1939) as shonkinite. The breccia consists of K-feldspar fragments from the host pyroxene syenite of the Diana complex.

The glacially smoothed upper surface of the roadcut reveals the presence of three major igneous phases: 1) a dark, pyroxene-rich dike that crosscuts the anorthosite, contains anorthosite xenoliths, and contains a large irregular, disrupted mass of sulfidic calcsilicate; 2) a coarse grained, Marcy-type anorthosite facies with andesine crystals 6-8" across; and 3) a fine grained anorthositic phase. Some of the coarse grained facies has been crushed and these portions bear some resemblance to the finer grained phase (note, for example, those places where fractures cross large andesine grains and produce finer grained material). However, close inspection of the finer grained material reveals the presence of ophitic texture with pyroxenes of approximately the same size as the plagioclase, and this texture and association are much better explained as igneous in origin. Therefore, the texture of the fine grained phase is interpreted as igneous in origin and may be due to chilling near the contact of the Oregon Dome massif. By contrast, large (3-4 cm) rafts of coarse grained, ophitic gabbroic anorthosite seem to be "flat" in the fine grained phase. Analyses of typical anorthositic rocks are shown in Table 5.

The pyroxene-rich ferrogabbro dike shows "soft" contacts with the anorthosite and is interpreted as essentially coeval. Zircons from it give a minimum age of 1087 Ma and, by comparison with other Adirondack anorthosites, its emplacement age is set at ca. 1135 Ma. The composition of the ferrogabbro is shown in table 5 where it is seen to be rich in TiO_2 and P_2O_5 . Similar rocks occur together with other Adirondack anorthosites and are interpreted as late, Fe-enriched differentiates of a Fenner-type fractionation trend (see fig. 11). It is suggested that further differentiation within these rocks can result in liquid immiscibility and the production of magnetite-ilmenite liquids.

TABLE	E 5 Jotunite	Anorthositic Gabbro Green Mt	Anorthosite Green Mt	Anorthosite Owis Head	Mangerite Tupper Lake	Keene Gn. Hulls Fails	Marcy-type Anorthosite ^a	Whiteface Anorthosite ^a
No. of Samples	1	1	1	٦	3	2	4	7
SiO ₂	47.16	55.88	56.89	53.65	62.12	51.63	54.54	53.54
TiO ₂	2.20	1.6	0.47	0.52	0.87	· 3.1	0.67	0.72
Al ₂ O ₃	17.23	18.23	23.82	24.96	16.48	14.23	25.61	22.50
Fe2O3	2.75	2.4	1.21	0.41	1.49	2.1 .	1.00	1.26
FeO	9.24	6.57	1.3	0.70	3.96	13.5	1.26	4.14
MnO	0.15	0.09	0.02	0.02	0.09	0.16	0.02	0.07
MgO	2.71	2.08	0.65	1.45	1.06	2.63	1.03	2.21
CaO	9.04	4.87	8.19	12.21	. 3.27	6.5	9.92	10.12
Na ₂ O	6.61	4.26	5.38	3.92	4.81	2.67	4.53	3.70
K20	2.27	2.76	1.13	1.20	5.13	2.41	1.01	1.19
P205	0.59	0.48	0.09	0.09	0.30	0.57	0.09	0.13
H2O	<u>· 0</u>	0.09	0.42	_0.04	0.32	0.07	_0.55	0.12
Total	99.70	99.94	99.57	99.17	99.90	99.57	100.17	100.00

The upper, weathered surface of the outcrop affords the best vantage point for studying the textures and mineralogy of the anorthositic rocks. In several places there can be seen excellent examples of garnet coronas of the type that are common throughout Adirondack anorthosites. These coronas are characterized by garnet rims developed around iron-titanium oxides and pyroxenes. Recently McLelland and Whitney (1977) have succeeded in describing the development of these coronas according to the following generalized reaction:

Orthopyroxene + Plagioclase + Fe-bearing oxide + quartz = Garnet + clinopyroxene.

This reaction is similar to one proposed by de Waard (1965) but includes Fe-oxide and quartz as necessary reactant phases. The products are typomorphic of the garnet-clinopyroxene subfacies of the granulite facies (de Waard 1965). The application of various geothermometers to the phases present suggests that the P,T conditions of metamorphism were approximately 8 kb and 700±50°C respectively.

51.0	2.0	Minor marble, amphibolite, and calcsilicate rock. Predominantly very light colored sillimanite-garnet-quartz- feldspar leucogneisses interpreted as minimum-melt granitic
а 1		due to anatexis of kinzigite near Oregon dome anorthosite. Enclaves of spinel- and sillimanite-bearing metapelite are present.
52.0	1.0	Junction to NY Rt. 8 and NY Rt. 30. Continue south on NY Rt. 30. To the west of the intersection are roadcuts in garnetiferous metasediment. A large NNE normal fault passes through here and fault breccias may be found in the roadcut and the woods beyond.
52.5	.5	Entering granitic-charnockitic gneiss on northern limb of the Glens Falls syncline. Note that dips of foliation are to the south.
54.8	2.3	Entering town of Wells which is situated on a downdropped block of lower Paleozoic sediments. The minimum displacement along the NNE border faults has been

		determined to be at least 1000 meters.
58.3	3.5	Silver bells ski area to the east. The slopes of the ski hill are underlain by coarse anorthositic gabbro that continues to the
		west and forms the large sheet just south of Speculator.
60.3	2.0	Entrance to Sacandaga public campsite. On the north side of NY Rt. 30 are quartzo-feldspathic gneisses and
×		calcsilicates. An F ₁ recumbent fold trends sub-parallel to
		the outcrop and along its hinge line dips become vertical.
60.8	.5	Gabbro and anorthositic gabbro.
62.0	1.2	STOP 9. Pumpkin Hollow.

STOP 9.

Large roadcuts on the east side of Rt. 30 expose excellent samples of the Sacandaga Fm. At the northern end of the outcrop typical two pyroxene-plagioclase granulites can be seen. The central part of the outcrop contains good light-colored garnet-microcline-quartz gneisses (leucogneisses). Although the weathered surfaces of these rocks are often dark due to staining, fresh samples display the typical white vs. grey color of the Sacandaga Fm. The characteristic and excellent layering of the Sacandaga Fm. is clearly developed. Note the strong flattening parallel to layering. Towards the southern end of the outcrop calc-silicates and marbles make their entrance into the section. At one fresh surface a thin layer of diopsidic marble is exposed.

At the far southern end of the roadcut there exists an exposure of the contact between the quartzo-feldspathic gneisses of the Piseco anticline and the overlying Sacandaga Fm. The hills to the south are composed of homogenous quartzo-feldspathic gneisses coring the Piseco anticline (note how ruggedly this massive unit weathers). The Sacandaga Fm. here has a northerly dip off the northern flank of the Piseco anticline and begins its descent into the southern limb of the Glens Falls syncline.

The pronounced flaggy layering in the Sacandaga Fm. is not of primary sedimentary or volcanic origin. Instead it is tectonic layering within a "straight" gneiss. Hand specimen and microscopic inspection of the light layers, particularly, reveals the existence of extreme grain size reduction and ductile flow. Long quartz rods consist of rectangular compartments of recovered quart and annealed feldspar grains occur throughout. The rock is clearly a mylonite with its mylonitic fabric parallel to compositional layering.

The chemistry of the light colored layers in the Sacandaga Fm. indicates that they are minimum melt granites. As one proceeds away from the core of the Piseco anticline, these granitic layers can be traced into less deformed sheets and veins of coarse granite and pegmatite. In the most illustrative cases the granitic material forms anastamozing sheets that get grain size reduced and drawn into parallelism as high strain zones are approached. The Sacandaga Fm. is interpreted as an end result of this process and represents a mylonitized migmatite envelope developed in metapelites where they were intruded by AMCG granites at ca. 1150 Ma and then intensely strained during the Ottawan Orogeny at ca. 1050 Ma. This interpretation is consistent with field relationships, the presence of spinel and sillimanite restites in the leucosomes, and with the fact that similar metapelitic rocks are crosscut by ca. 1300 Ma tonalites. The latter observation makes the Sacandaga Fm. protoliths older than the ca. 1150 Ma granitic rocks in the Piseco anticline and makes an intrusive relationship obligatory despite the conformable contact at the south end of the roadcut.

62.5-67.0	.5-4.5	All exposures are within the basal quartzo-feldspathic gneisses at the core of the Piseco anticline.
67.0	4.5	Re-enter the Sacandaga Fm. Dips are now southerly.
68.0	1.0	In long roadcuts of southerly dipping pink, quartzo- feldspathic gneisses with tectonic layering. The coarse grain size of the gneissic precursors can be seen in many layers.
70,4	2.4	Cross bridge over Sacandaga River.
74.4	4.0	Bridge crossing east corner of Sacandaga Reservoir into Northville, N.Y.

END LOG

